

EASTMAIN RESOURCES INC. TSX:ER; OTCQX:EANRF

CORPORATE PRESENTATION - SEPTEMBER 2017



FORWARD-LOOKING STATEMENTS

Certain information set forth in this presentation may contain forward-looking statements that involve substantial known and unknown risks and uncertainties. Forward-looking statements consist of statements that are not purely historical, including statements regarding beliefs, plans, expectations or timing of future plans, and include, but not limited to, statements with respect to any potential director nominations, actions taken in respect of director nominations received by Eastmain, actual results of current and future exploration activities at the Company's properties, and the potential success of the Company's future exploration and development strategies. These forward-looking statements are subject to numerous risks and uncertainties, certain of which are beyond the control of Eastmain, including, but not limited to he results of matters to be considered at the upcoming annual and special meeting of shareholders of Eastmain, the impact of general economic conditions, industry conditions, dependence upon regulatory approvals, the availability of financing, timely completion of proposed studies and technical reports, and risks associated with the exploration, development and mining industry generally such as economic factors as they affect exploration, future commodity prices, changes in interest rates, safety and security, political, social or economic developments, environmental risks, insurance risks, capital expenditures, operating or technical difficulties in connection with development activities, personnel relations, the speculative nature of gold exploration and development, including the risks of diminishing quantities of grades of Mineral Resources, contests over property title, and changes in project parameters as plans continue to be refined. Readers are cautioned that the assumptions used in the preparation of such information, although considered reasonable at the time of preparation, may prove to be imprecise and, as such, undue reliance should not be placed on forward-looking statements. The Company assumes no obligation to update such information, except as may be required by law.



EASTMAIN RESOURCES

AGGRESSIVE EXPLORATION IN JAMES BAY, QUEBEC

POSITION;

DISTRICT POTENTIAL

- Recognized board and management team
- Track record of exploration, development and production success

MOST
AGGRESSIVE
JUNIOR IN
JAMES BAY

TOP LAND

3 KEY ASSETS

- Archean greenstone belt setting
- Testing mineral resource growth potential of 3 key assets
- > 2-5 active drill rigs

- > 1,320 sq km of properties
- Key assets in close proximity to Goldcorp's Eleonore Gold Mine
- Significant infrastructure already in place
- > Emerging gold camp

{1}

Clearwater: Advancing Towards Development



Eastmain Mine: Historic production & resources



Eleonore South JV: JV partners Goldcorp and Azimut



EASTMAIN CAPITAL STRUCTURE

TSX:ER; OTCQX:EANRF

CAPITAL STRUCTURE	September 15, 2017
Shares outstanding	193,011,814
Options (W Avg Life – 5.4 yrs, \$0.69)	10,153,605
Warrants (expiry 11/10/18, \$0.50)	6,899,999
Fully-Diluted	210,065,418
Market Capitalization (20-day VWAP)	\$66 million
Share Price (20-day VWAP)	\$0.34
52 Week High/Low	\$0.97 - \$0.30
Daily Avg Vol (20-day avg)	550,987

ANALYST SUPPORT















CASH & MARKETABLE SECURITIES (as of September 6, 2017)

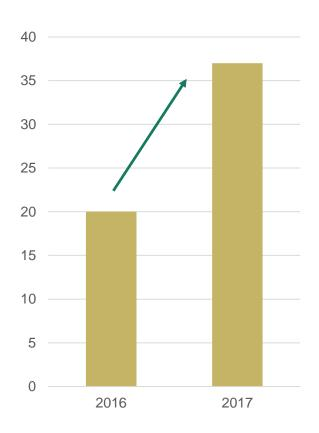
C\$10.0M



SHAREHOLDER SUPPORT

46%

INCREASE TO INSTITUTIONAL HOLDERS



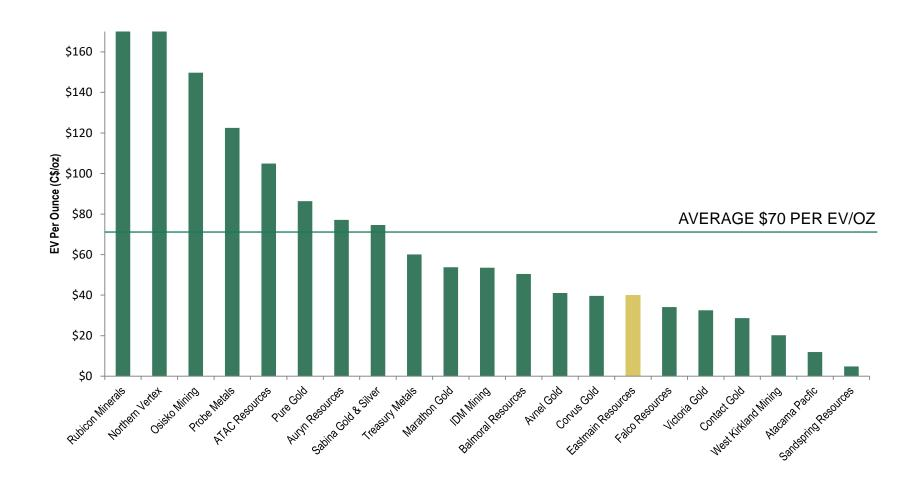
INSTITUTIONAL SHAREHOLDERS - 37%			
Polygon	17.1 million	8.9%	
Eldorado Gold	8.9 million	4.6%	
RBC Asset Management	7.7 million	4.0%	
Gabelli & Company	3.6 million	1.9%	
Van Eck	3.5 million	1.8%	
Konwave Gold 2000	2.8 million	1.5%	
Caisse du Depot (Sodémex)	2.6 million	1.3%	
Mackenzie Investments	2.0 million	1.0%	
AGF	1.6 million	0.8%	
US Global	1.5 million	0.8%	
Commodity Discovery Fund	1.5 million	0.8%	
Evanachan	1.0 million	0.5%	
SIDEX	0.9 million	0.5%	
Industrial Alliance Inv Mgmt	0.8 million	0.4%	

INSIDERS - 2%			
Claude Lemasson	1.6 million	0.8%	
Blair Schultz	1.5 million	0.8%	
Mike Hoffman	0.3 million	0.2%	
Joe Fazzini	0.3 million	0.2%	
Laurie Curtis	0.2 million	0.1%	



SIGNIFICANT VALUE OPPORTUNITY – EV/OZ

UPCOMING CATALYSTS SHOULD INCREASE VALUE IN LINE WITH PEERS



Data compiled by Laurentian Securities based on most recent company financial reports, Capital IQ and LBS compilation September 11, 2017. *Eastmain data Includes Clearwater MI&I mineral resources (September 2017) and Eastmain Mine historic resources (255,000 oz @ 10 g/t Au).



THE DEVELOPMENT PATH

ACCELERATING THE MOMENTUM



Clearwater's Eau Claire Deposit (60% spend)

- Updated mineral resource September 2017
- ➤ Baseline environmental studies 2H 2017
- Growth-focused exploration around Eau Claire and surrounding satellite targets - 2H 2017
- ➤ PEA 1H 2018

Updated Eau Claire Mineral Resource¹:

826,000 oz @ 6.16 g/t Au M&I 465,000 oz @ 6.49 g/t Au Inf

> TOTAL M&I GRADE +51%

EXPLORATION ADVANCED DEVELOPMENT PRODUCTION



Eléonore South JV (15% spend)

- Exploration targeting a prospective gold corridor next to Goldcorp's world-class Eleonore Gold mine
- > JV Partners: Goldcorp and Azimut

2 Eastmain Mine Project (25% spend)

- ➤ High-grade gold, silver and copper historic resource
- Historic resource conversion to NI 43-101 compliance - 4Q 2017
- Exploration NW along the mine trend, with focus around the <u>new</u> Julien Discovery



CENTRAL JAMES BAY GOLD CAMP

CANADA'S EMERGING GOLD DISTRICT



Production

The Canadian Shield has produced over 200 million ounces of gold



Exploration

Potential for many more discoveries as exploration advances



Development

Improved infrastructure to speed up pace of exploration



Life Cycle

James Bay is one of the youngest camps in the Canadian shield

District	First Gold Pour (Year)	Production & Reserves (Millions of Ounces)	
Central James Bay	2014	7	
Rice Lake	2005	2	
Casa Berardi	1988	3	
Detour	1983	23	
Hemlo	1981	21	
Chibougamau	1952	7	
Red Lake	1930	28	
Rouyn-Noranda	1927	20	
Val D'or	1923	30	
Kirkland Lake	1915	45	
Timmins	1909	74	



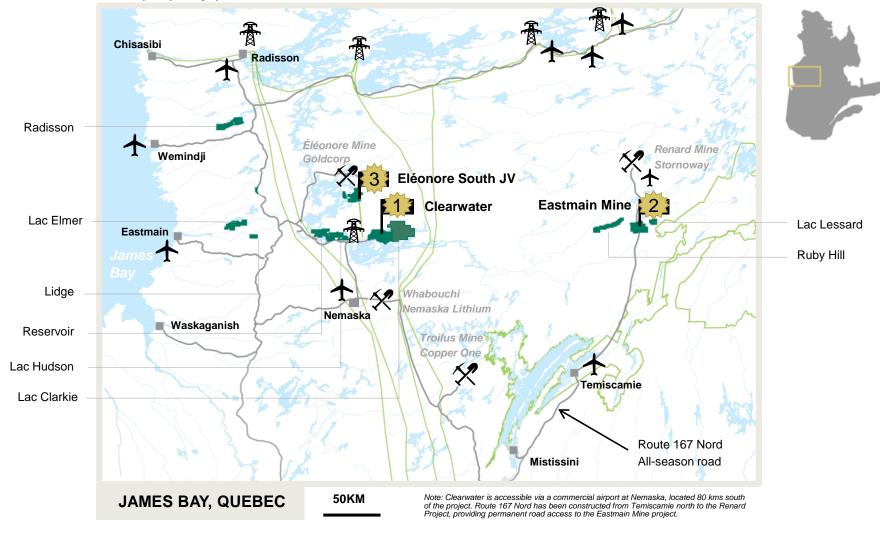
^{1.} The production and reserve figure for James Bay Central Camp includes Eastmain's resources as there are currently no reserves. 2. The Eastmain mine extracted 40,000 ounces in 1995. 3. Casa Berardi and Chibougamau are located in Southern James Bay Source: Company reports, government studies, and academic journals. Compiled in 2016.



AN EMERGING GOLD CAMP

SUPERIOR INFRASTRUCTURE - HIGH QUALITY ASSETS

Total property portfolio - 127,721 hectares





CLEARWATER PROJECT

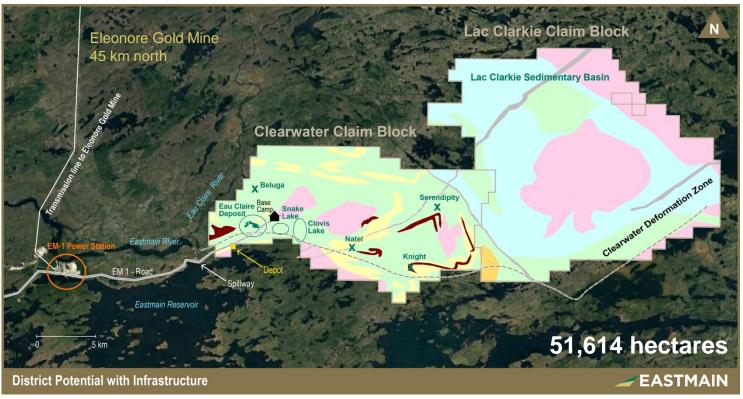
STRATEGICALLY POSITIONED AND INFRASTRUCTURE-RICH

READY-INFRASTRUCTURE:

- 30-person camp incl. full-kitchen, core-shack and cabins
- hydro-power (20 kms away), all-season roads and nearby airports

DISTRICT-SIZED POTENTIAL IN SAFE JURISDICTION

- Advancing the Eau Claire deposit & testing the nearby targets at Clearwater and Clarkie
- 40 km major structure (deformation zone) along southern border of the properties



INCREASED GRADE AND CONFIDENCE

CONSERVATIVE APPROACH

- Tighter wire frames
- Tighter search ellipses with composites
- Minimum mining width to 2.0 m
- Increased open pit mining cost

Total Mineral Resource Estimate(1)

Category	Tonnes	Grade (g/t Au)	Contained Au (oz)
Measured	932,000	6.67	200,000
Indicated	3,238,000	6.01	626,000
Measured & Indicated	4,170,000	6.16	826,000
Inferred	2,227,000	6.49	465,000

Mineral Resources for a potential Open Pit and Underground scenario

	Open Pit ⁽²⁾⁽³⁾⁽⁴⁾		Open Pit ⁽²⁾⁽³⁾⁽⁴⁾ Underground ⁽²⁾⁽³⁾⁽⁴⁾			
	(surface to 150 m)		(150 m – 860 m)			
Category	Tonnes	Grade	Contained	Tonnes	Grade	Contained
Category	Tomics	(g/t Au)	Au (oz)		(g/t Au)	Au (oz)
Measured	618,000	6.69	133,000	314,000	6.64	67,000
Indicated	610,000	5.10	100,000	2,628,000	6.22	526,000
Measured & Indicated	1,228,000	5.90	233,000	2,942,000	6.26	593,000
Inferred	39,000	4.78	6,000	2,188,000	6.52	459,000
	20% of total mineral resource		80% of to	tal minera	l resource	

RESOURCE PARAMETERS	
Exchange rate	\$0.80 USD = CAD \$1.00
Gold price (per ounce)	\$1,250 USD / \$1,563 CAD
Estimation method	ID ³ interpolation
Drill spacing:	
450W outcrop (0 m - 100 m depth)	12.5 m – 25 m
Deposit core (100 m - 400 m)	25 m
Balance of the deposit	>25 m
Block model	5 m x 5 m x 5 m
Composites required:	
Measured	6 composites, 2 drill holes, w/in 20 m x 20 m x 5 m
Indicated	6 composites, 2 drill holes, w/in 45 m x 45 m x 15 m
Inferred	3 composites, 1 drill hole, w/in 100 m x 100 m x 20 m
Open pit cut-off grade	0.5 g/t Au
Underground cut-off grade	2.5 g/t Au
Process recovery	95%
Assumed operating costs	
Open pit mining cost (per tonne mined)	\$2.80 USD / \$3.50 CAD
Underground mining cost (per tonne mined)	\$56.00 USD / \$70.00 CAD
General & administrative (per tonne processed)	\$4.00 USD / \$5.00 CAD
Processing cost (per tonne processed)	\$16.00 USD / \$20.00 CAD
Mining loss / dilution (open pit)	5% / 5%
Assumed overall pit slope angle	50 degrees
Capped grades:	
450W Zone	120 g/t Au (QT); 45 g/t Au (HGS, NW, WNW, Extra)
850W Zone	40 g/t Au (QT); 10 g/t Au (others)

- Mineral resources which are not mineral reserves do not have demonstrated economic viability. All figures are rounded to reflect the relative accuracy of the estimate. Composites have been capped where appropriate.

 Open pit mineral resources are reported at a cut-off grade of 0.5 g/t gold outside the conceptual pit shell.
- Cut-off grades are based on a gold price of US\$1,250 per ounce, a foreign exchange rate of US\$0.80, and a gold recovery of 95%.

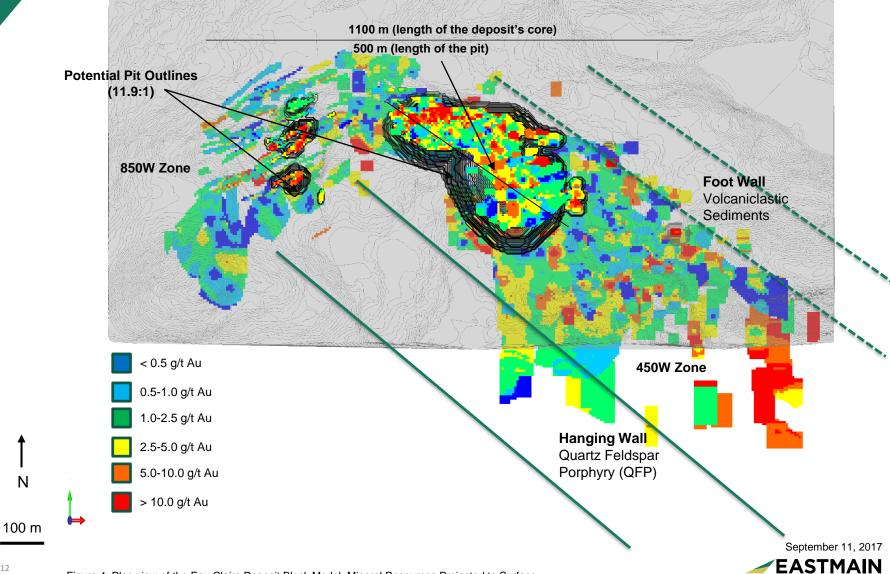
 3) The results from the pit optimization are used solely for the purpose of testing the "reasonable prospects for economic extraction" by an open pit and do not represent an attempt to estimate mineral reserves. There are
 - no mineral reserves on the Clearwater Property. The results are used as a guide to assist in the preparation of a mineral resource statement and to select an appropriate resource reporting cut-off grade.

 Pit optimization parameters and cut-off grades are outlined in the Resource Parameter table.



INCREASED GRADE AND CONTINUITY OF AU MINERALIZATION

STRICTER PARAMETERS WITHIN CONTROLLING FEATURES

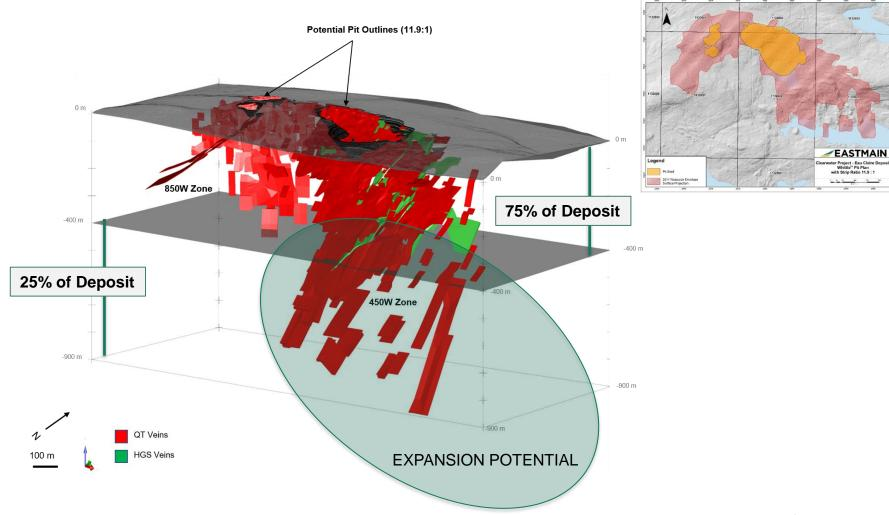


Ν

NEW UNDERSTANDING OF HGS VEINS

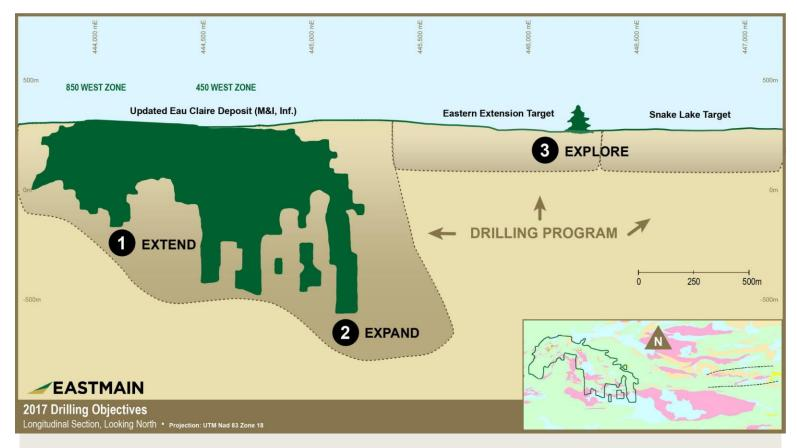
UPDATED SMALLER POTENTIAL OPEN PIT SCENARIO ~150 m DEPTH

Rotated Long Section of the Eau Claire Deposit's Vein Wire Frames



2H17 GROWTH DRILLING OBJECTIVES

NEW DRILLING 15,000 m - RELEVANT DATA WILL BE USED FOR 1H18 PEA



EAU CLAIRE DRILLING PROGRAM OBJECTIVES

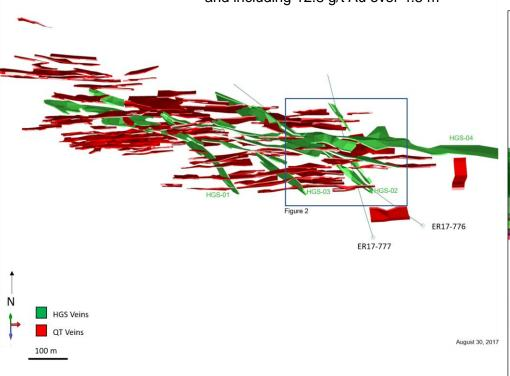
- EXTEND high-grade schist veins and main QT trending veins
- EXPAND limits of the mineralized envelope
- 3 EXPLORE east of Eau Claire, including the Snake Lake target

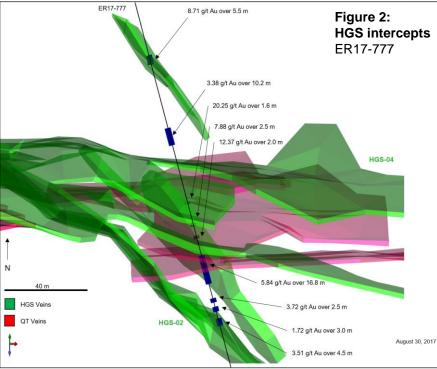


HIGH-GRADE SCHIST VEINS & QT VEINS

OPEN ALONG STRIKE & DOWN-DIP

- At least 4 HGS veins; Widths ranges up to 13 m, averages 3 m
- Recent drilling demonstrates high grades and broad intervals
- ER17-776 Drilled along HGS-02 vein over 143 m and includes multiple major intercepts:
 - o **6.25 g/t Au over 4.5 m**, including 9.36 g/t Au over 1.5 m
 - o **15.3 g/t Au over 6.0 m**, including 41.6 g/t Au over 2.0 m
 - o 3.98 g/t Au over 8.3 m, including 8.70 g/t Au over 2.5 m
 - 7.09 g/t Au over 35.8 m, including 9.23 g/t Au over 13.7 m, and including 12.8 g/t Au over 4.5 m

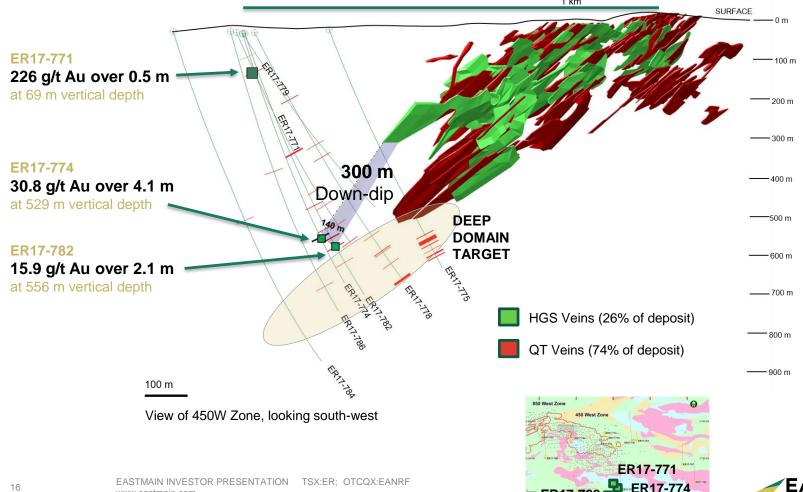




EAU CLAIRE: EXPLORATION OPPORTUNITY

MINERALIZATION CONTINUES AT DEPTH

- **Deposit plunges steeply SW**, between volcanics and metasediments
- **New HGS mineralization** 300 m down-dip and 140 m apart
- New shallow mineralization 1 km from 450W Zone outcrop
- Recent Deep Domain drilling successful





HIGHLIGHTS AND CATALYSTS

EXPLORING THE CLEARWATER PROPERTY

EXPLORATION OBJECTIVES

GROWTH of mineral resources

EXPANSION of vein limits

NEW SCHIST VEINS potentially analogous to Integra's Sigma deposit

UPCOMING CATALYSTS

Mineral resource update (Issued Sept 11, 2017)
Growth-focused drilling program (2H 2017)
Maiden Preliminary Economic Assessment (1H 2018)



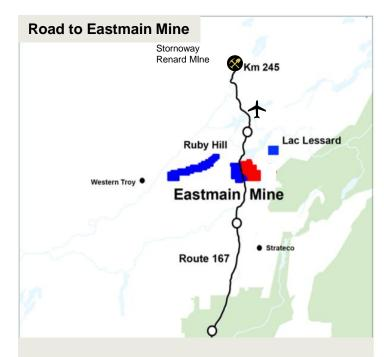






EASTMAIN MINE PROJECT REVITALIZATION

INFRASTRUCTURE AND EXPLORATION UPSIDE



PROPERTY - 8,014 hectares

Permanent all-weather road, onsite airstrip, generator-power

50 person-camp incl. full-kitchen, core shack and cabins

James Bay gold district greenstone belt (volcanics)

100% ownership



HISTORIC MINING & RESOURCE

- MINED: 40,000 ozs at 10.58 g/t Au (1995)
- RESOURCE¹: 255,750 oz of 10 g/t Au in 878,000 tonnes (A&B and C Zones) (1999 & 2004)
- \$40M invested by previous owners on exploration & development

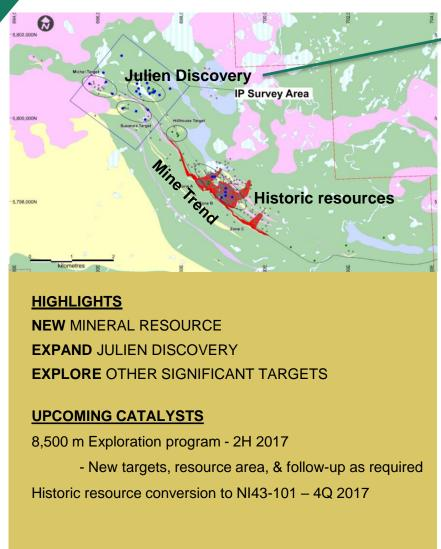


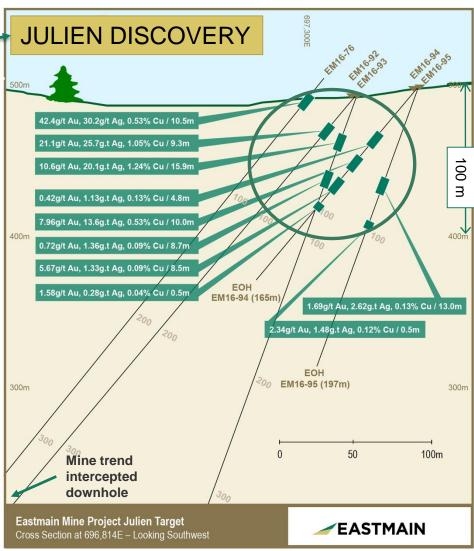
Note 1. The Eastmain Mine (past-producing) Historical Resources is not NI 43-101 compliant. A Qualified Person has not done sufficient work to classify them as mineral resources. The issuer is not treating these historical resources as current mineral resources and these resources should not be relied on.



EASTMAIN MINE PROJECT – UNTAPPED POTENTIAL

MINING (1995), RESOURCES CONFIRMED (1999 & 2004), NEW DISCOVERY (2017)



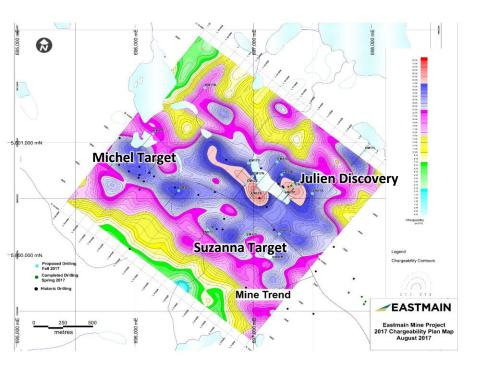


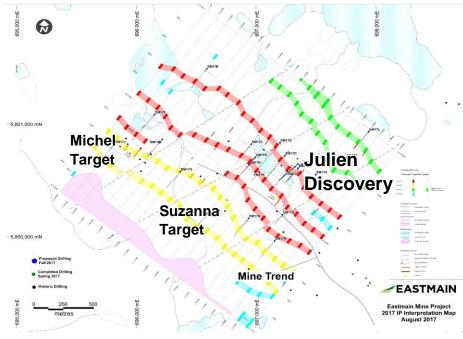


EASTMAIN MINE PROJECT – IP SURVEY

SEVERAL HIGH-PRIORITY DRILL TARGETS

- 2-km x 2-km area with 100-m line spacings, with depth penetration of +/- 200-m
- Several of the strong conductive trends are open at depth and along strike
- Seven parallel chargeability trends following the Mine Trend, and on either side
 - o Potential **extension of the Mine Trend NW** (beyond the survey)
 - o Potential for parallel mineralized horizons
- 17 drill holes (up to 5,500 m) planned as part of the 8,500 m program
 - Julien, Suzanna and Michel Target areas
 - Including 1,000 m at 2017's Julien Discovery

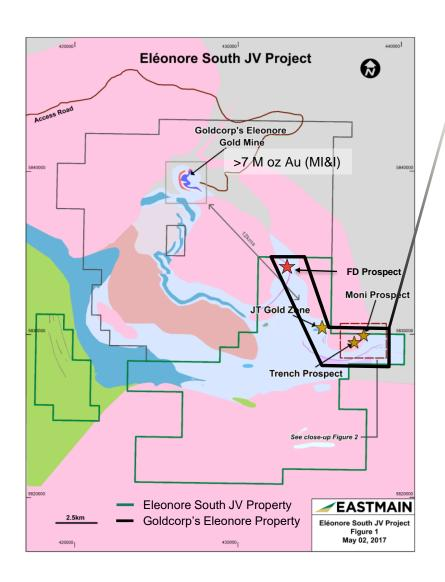


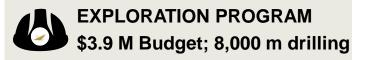




EXPLORATION OPPORTUNITY NEXT TO WORLD-CLASS GOLD MINE

ÉLÉONORE SOUTH JV PROPERTY





Property size: 147 sq km

JOINT VENTURE PARTNERS:

- Eastmain (36.7%)
- Goldcorp (36.7%)
- Azimut (26.6% Operator: 2016 1H2017)

GOLDCORP'S ELEONORE MINE:

- One of Goldcorp's Flagship mines
- 2017 gold production forecast: 315,000 oz (\$985/oz AISC)
- · Sedimentary-hosted gold deposit

ESJV PROSPECTIVE CORRIDOR

- 4 km long x 0.5 km wide
- Moni Prospect to JT Prospect
- Hydrothermally altered tonalite intrusion near the metasediments contact

PROPERTY IS UNDEREXPLORED

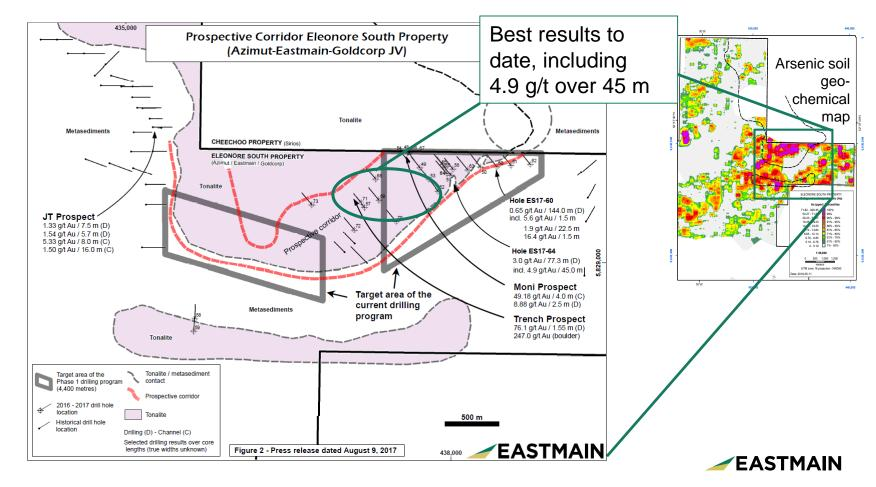


POTENTIAL LARGE HYDROTHERMAL-MAGMATIC MINERALIZED ZONE

EXPORATION BUDGET INCREASED 90%

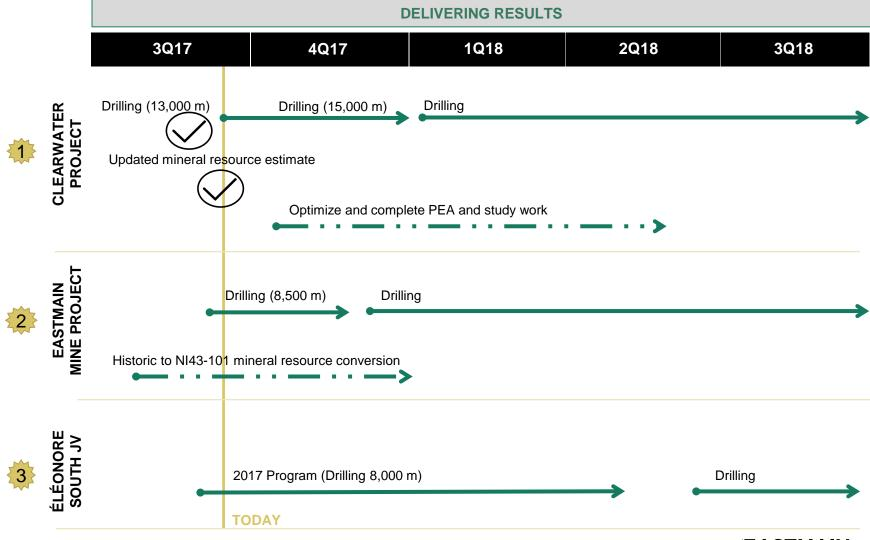
TARGETING POTENTIAL DISCOVERY

- 1. **Drilling 8,000 metres**: Phase 1: 4,400 m, Phase 2: 3,600 m;
- 2. High-definition heliborne magnetic survey: 980 line-km at 25-m line spacing;
- 3. Stripping Moni Prospect
- 4. Geochemical survey property-wide lake-bottom sediments
- 5. Prospecting property-wide



GROWTH FOCUSED

UPCOMING CATALYSTS AND PROGRAMS (calendar year)



FOR MORE INFORMATION

Claude Lemasson P.Eng., MBA

President & CEO

lemasson@eastmain.com

Alison Dwoskin CPIR

Manager, Investor Relations

dwoskin@eastmain.com

Office: 647-347-3735

www.eastmain.com

TSX:ER

OTCQX:EANRF



APPENDIX



BOARD AND MANAGEMENT

STRENGTH IN ENGINEERING, GEOLOGY & CAPITAL MARKETS

WELL-ESTABLISHED BOARD OF DIRECTORS

Laurence (Laurie) Curtis

Chairman

Michael Hoffman

Mine Engineer & Executive

Claude Lemasson

President & CEO and Director

Blair Schultz

Capital markets experience

Hervé Thiboutot, Geological Engineer

Integra Senior VP (Quebec)

MANAGEMENT TEAM

Claude Lemasson, P.Eng, MBA

President & CEO

- Highly-skilled mining professional
- 30 yrs of mine dev't & operational experience
- Direct experience with Goldcorp's Éléonore project in northern Québec

Joe Fazzini, CPA, CFA, CA

CFO & VP Corporate Development

 10+ yrs advising and auditing global gold and base metal producers through PwC & Dundee Capital Markets.

Alison Dwoskin, CPIR

Manager, Investor Relations

10+ yrs in mining Investor Relations

Bill McGuinty, P.Geo

VP Exploration

 30 yrs experience in Canada and Latin America, from exploration to environmental and feasibility studies

Manuel Ng-Lai, P.Eng

Project Engineer

10+ yrs in the technical services sector

Carl Corriveau, P.Geo, SEG

Exploration Manager

 15+ yrs industry experience, including project management and evaluation, advancing projects from exploration through economic studies



CLEARWATER - EAU CLAIRE GEOLOGY

SUMMARY

Two distinct gold bearing vein systems: Quartz-Tourmaline (QT) and High-Grade Schist (HGS) veins.

The Company's recently completed infill program (+52,000 m) provided an improved understanding regarding the structurally-controlled QT and HGS veins. The veins exist within the guartz-feldspar porphyry hanging-wall and volcaniclastic foot-wall, and represent key controls for gold enrichment zones. The controlling hanging-wall and foot-wall continue to depth, and will guide future expansion drilling programs.

At the 450W Zone, improved definition of QT veins in certain parts of the deposit form an en-echelon grouping overall, with locally denser vein clusters. Both the overall QT vein array and the clusters appear to 'climb downward' steeply to the east, creating an interpreted steep SE plunge to the vein system. This orientation will be used to guide deep drilling of the deposit while the spacing of the interpreted QT vein clusters will also be tested. HGS vein dimensions were also better defined by the infill program. Potential exists to intersect these structures down-plunge to the east below the deposit, as expansion of the resource envelope.

Drilling confirmed the current geologic understanding of the QT Veins. Infill drilling has identified new vein clusters in certain areas of the deposit. Similar to the multiple vein cluster seen in surface exposure at the 450W outcrop, a second cluster set was discovered approximately 400 m southeast, at a 380 m vertical depth at the lower extent of infill drilling. A similar cluster is also seen at a depth of approximately 175 m to 200 m depth roughly midway between these two clusters. Within the clusters, which can extend up to 100 m in strike, the QT veins can thicken to 2-3 m in width. Additional analysis will be conducted on how these clusters of denser and higher-grade veins are distributed within the deposit and how they would relate to future development.

Infill drilling improved definition of the HGS veins, which can report high gold grades and are interpreted to cross cut the 450W suite of QT Veins. Currently, four veins in the 450W area are classified as HGS veins, with two, HGS-02 and HGS-04, being traced over substantial distances across the deposit. HGS veins are of variable width, ranging up to 13 m, and averaging 3 m in width. In addition to the guartz-tourmaline mineralization common to all gold bearing zones in the Eau Claire deposit, the HGS veins are strongly sheared/foliated and are composed of variable amounts of typical host rock alteration minerals including actinolite, biotite, carbonate and silica. Despite being limited in number, HGS Veins are observed to be, on average, thicker than the QT veins while hosting similar grade gold mineralization.

The HGS-02 vein has an identified strike extent of approximately 350 m and 330 m of dip extent. The HGS-04 vein has a strike extent of 650 m and dip extent of 300 m. Both HGS-02 and HGS-04 remain open along strike and down-dip. Additional work is currently underway to test and extend the known limits of the HGS Veins.

EASTMAIN INVESTOR PRESENTATION TSX:ER; OTCQX:EANRF www.eastmain.com **EASTMAIN**

CLEARWATER - SNAKE LAKE GEOLOGY

SUMMARY

Two types of gold mineralization at the Snake Lake Target

- 1) Similar to the Eau Claire deposit.
- Quartz tourmaline veins are hosted within a thick sequence of basalt flows, tuffs and interbedded metasedimentary rocks which have been intruded by felsic dykes.
- As at Eau Claire, the entire sequence has been heavily deformed and sheared resulting in development of a deformation zone with strong and extensive foliation and local shearing.
- 2) Significant zones of sulphide mineralization (pyrite, pyrrhotite, +/- arsenopyrite +/- chalcopyrite) are also reporting gold mineralization within the deformation zone.



EASTMAIN MINE PROJECT GEOLOGY

SUMMARY

- The project is underlain by the Upper Eastmain River Greenstone Belt, which extends for 100 km in a north-northeast direction in vicinity of the property. The belt consists of one or more cycles of mafic to felsic metavolcanic and metasedimentary rocks surrounded by granite and granite gneiss, with ultramafic volcanic rocks (komatiite flows) being traced across the belt.
- Gold mineralization is mainly contained in siliceous stratabound units containing 10 to 30% pyrrhotite, pyrite and minor amounts of chalcopyrite.
- The Eastmain Mine historic resource (A,B & C) is spatially associated within a major structural deformation corridor, coinciding with strongly altered ultramafic volcanic rocks (komatiitic flows) intercalated with narrow lenses of felsic volcanic rocks within a thicker sequence of mafic volcanic flows
- 4 high-grade target zones northwest of the Eastmain Gold deposit were identified by rock samples, geophysics and drilling, in search of additional resources along the Mine Trend.
 - <u>Hillhouse Target</u> occurs 850 m northwest of the A and B Zones and consists of a 400 m long by 150 m wide area, containing anomalous rock samples with gold ranging from 0.5 to 39.5 g/t Au; silver ranging from 0.5 to 25.8 g/t Ag; and copper ranging from 0.1 to 2.4% Cu.
 - <u>Julien Target</u> is situated 1.7 km northwest of the A and B Zones. This target coincides with a
 magnetic high in Mine Trend rocks extending for a length of 500 m. The Julien target has been
 defined by anomalous rock samples containing from trace to 27.2 g/t Au; trace to 28.8 g/t Ag; and
 from trace to 2.3% Cu.
 - <u>Suzanna Target</u> is situated 600 m west of and parallel to the Julien anomaly. This target extends for a length of 375 m with anomalous rock assays ranging from 0.5 to 38.7 g/t Au, 0.5 to 26.6 g/t Ag and 0.1 to 3.06% Cu.
 - Michel Target is located 400 m north of the Suzanna anomaly and is defined by two clusters of anomalous rock samples ranging from 0.5 to 125.1 g/t Au; 0.5 to 12.5 g/t Ag; and 0.1 to 1.08% Cu.



ÉLÉONORE SOUTH JV GEOLOGY

SUMMARY

The Eléonore South's prospective corridor (from Moni to JT Prospects) is interpreted as a late-stage hydrothermal-magmatic mineralized system emplaced along the margins of the tonalite intrusion, close to, or at the contact with surrounding metasediments.

These indicators of the hydro-thermal magmatic system include the presence of hydrothermal breccia, sheeted veins, extensive pervasive alteration, no specific deformation zone related to alteration/mineralization, etc.

Further west, at the JT Prospect, this corridor may extend another 4 km north along the tonalite/metasediment contact to the FD Prospect, potentially doubling its length on the Property. Gold mineralization hosted in metasediments have been located, but remain under-explored and will be subject to systematic field assessment, which may lead to new drilling targets.

Main target types on the Property include:

- Shallow-depth/sub-cropping kilometre-scale large stockwork zones, or disseminated mineralization, hosted in a tonalite intrusion; and
- Gold-bearing high-grade pegmatite dykes, or pegmatite dyke swarms, hosted in the tonalite intrusion.



CLARKIE PROPERTY GEOLOGY

SUMMARY

Clarkie abuts the Clearwater Project to the east. Together, Clearwater and Clarkie cover 51,614 ha of prospective greenstone belt in the Eastmain/Opinaca district of James Bay, Quebec. The project shows 3 distinct geological domains which may host analogues to the Eleonore Gold Mine (Northern Sedimentary Basin), the Eléonore South JV (Central Intrusive Complex) and the Clearwater Deformation Zone.

The <u>Northern Sedimentary Basin</u> comprises two-thirds of the northern Clarkie claims. The basin is underlain by Clarkie Formation epiclastic rocks; greywacke, siltstone, polymictic conglomerate and iron formation. The Eleonore Gold Mine is hosted in greywacke within a similar basin approximately 60 km to the northwest. Conglomerates analogous to the Kirkland Lake gold camp conglomerates are also present and are indicative of regional structural/stratigraphic breaks which are prospective for gold mineralization.

The <u>Clearwater Deformation Zone</u> is the interpreted eastern extension from the Eau Claire deposit, trending for 40 km across the southern portion of both the Clarkie Property and the Clearwater Project. The presence of a mafic volcanic sequence within the deformation zone offers a potential analogue to the structurally controlled Eau Claire gold deposit.

The <u>Central Intrusive Complex</u> is composed of a tonalite intrusive with additional diorite-granodiorite phases centrally located within the Northern Sedimentary Basin. Gold mineralization within and on the margins of a tonalite intrusive have been the focus of 2016-2017 exploration at the Eleonore South Joint Venture property located 35 km to the northwest. Both the core of the circular-shaped intrusion at Clarkie and its contacts with sediments are considered highly prospective.

